Interactions between Human **Activities and the Structure** and Functioning of Wetland **Ecosystems**

Jan Květ^{1,3}, Hana Čížková², Martina Eiseltová⁴ and Jan Pokorný⁵

¹ University of South Bohemia, Faculty of Science, České Budějovice, Czech Republic

² University of South Bohemia, Faculty of Agriculture, České Budějovice, Czech Republic

³ Czech Academy of Sciences, CzechGlobe, Center for Global Change Research, Brno, Czech Republic

⁴ Crop Research Institute, Praha 6 – Ruzyně, Czech Republic

⁵ Enki, o.p.s., Třeboň, Czech Republic

Crucial question:

What is the "wise use of wetlands" postulated by the Ramsar Convention?

- Wise use = sustainable management = longterm maintenance of wetland ecosystem services
- Examples discussed:
- I. Fishponds and their reed-dominated littoral zones (= reed belts formed by helophytes)
- II. Mires (= bogs and fens)
- III. Wet grasslands in inundation areas of fishponds and in floodplains
- IV. General evaluation: wetland functioning as the basis of wetland ecosystem services

I. Fishponds and their reed-dominated littoral zones

Production ecology of fishponds and their littoral zones. Studied within the IBP (1965-74) and UNESCO's MaB program (since 1976)



Reed decline in fishpond and lake littoral zones. Studied within two EUREED EU Projects (1993 - 1998)

WHAT IS A FISHPOND?

An artifical shallow water reservoir used for fish production, with the possibility of a complete and periodical drawdown.

MAIN FISH SPECIES REARED IN CENTRAL EUROPEAN FISHPONDS:

Common carp (Cyprinus carpio) 88 %
(17 000 tons per year in the C.R.)

Grass carp (Ctenopharyngodon idella) plus
Silver carp (Hypophthalmichthys molitrix) 4 %

Tench (Tinca tinca) 1 %

Pike (Esox lucius)

Pikeperch (Sander lucioperca = Stizostedion I.)
Catfish (Silurus glanis)



Common carp – market size about 40 cm

FISH HARVEST

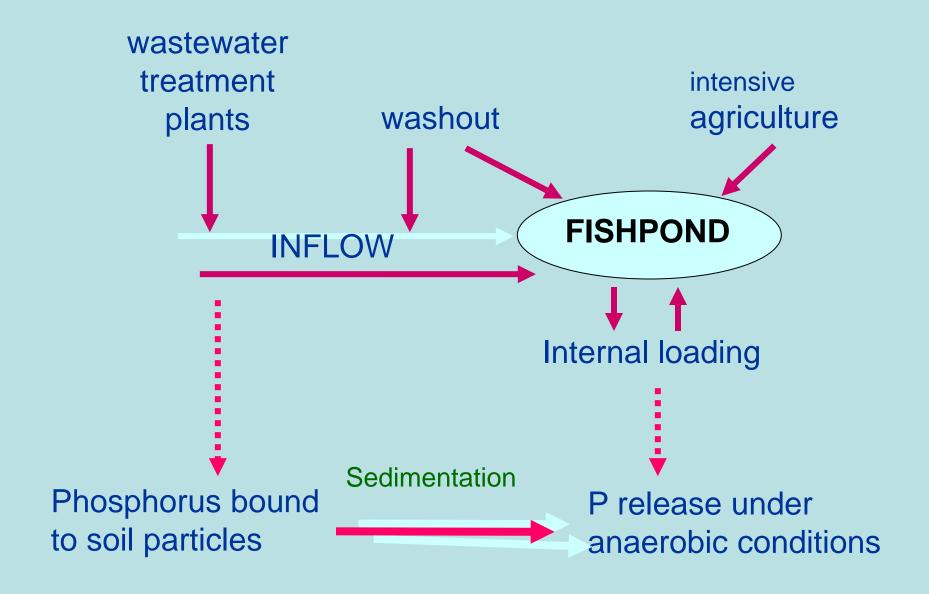


DEVELOPMENT OF FISHPOND MANAGEMENT in the present Czech Republic

Period	Area thous. ha	Production <i>Kg.ha</i> ⁻¹
12 th cent.	unknown	
14 th cent.	75	40
16 th cent.	180	40
18 th cent.	79	30
1850	35	25
1924	44	81
1956	50	137
1965	50	210
1975	51	328
1985	52	393
1995	52	423



HYPER-EUTROPHY OF FISHPONDS



Water bloom of *Microcystis* (Cyanobacteria) (Opatovický fishpond, August 19, 2002)





BIODIVERSITY DECLINE IN FISHPONDS

Increased intensity of fish farming

Biodiversity decline



Plants of clean water —— Ruderal plants

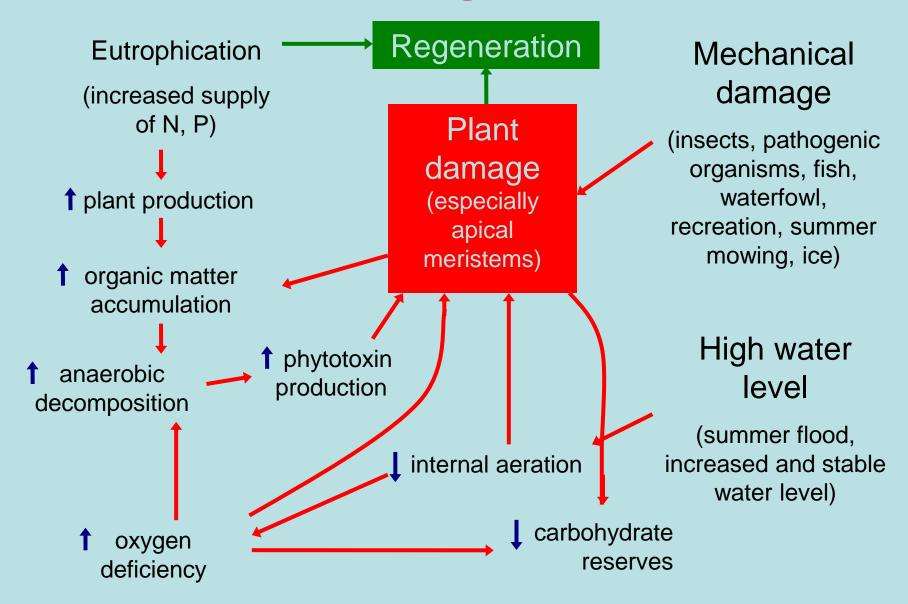
High fish feeding pressure —— Benthos decline

Decline of bird species richness

Reed decline in hyper-eutrophic habitats



Factors affecting reed decline



Properties of flooded soils

Flooding of soil pores:

- 1. Oxygen deficiency
- 2. Toxic products of microbial metabolism:
- Reduced iron and manganese,
- Hydrogen sulphide
- Organic acids, etc.



Reed root systems in:

Oligotrophic habitat

Hyper-eutrophic habitat

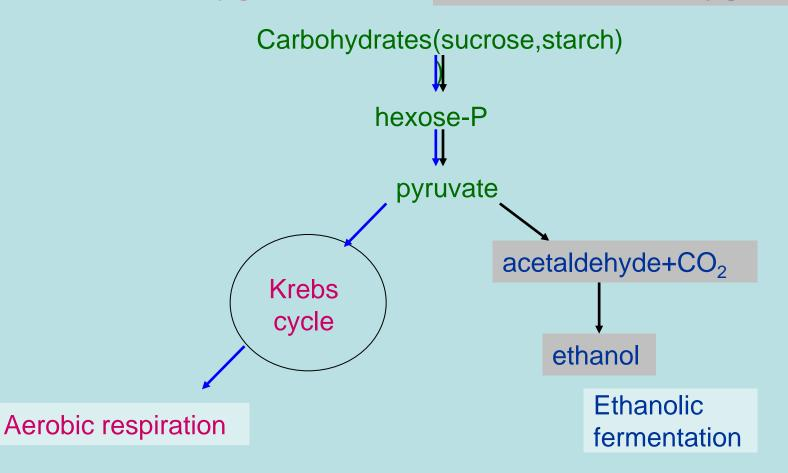




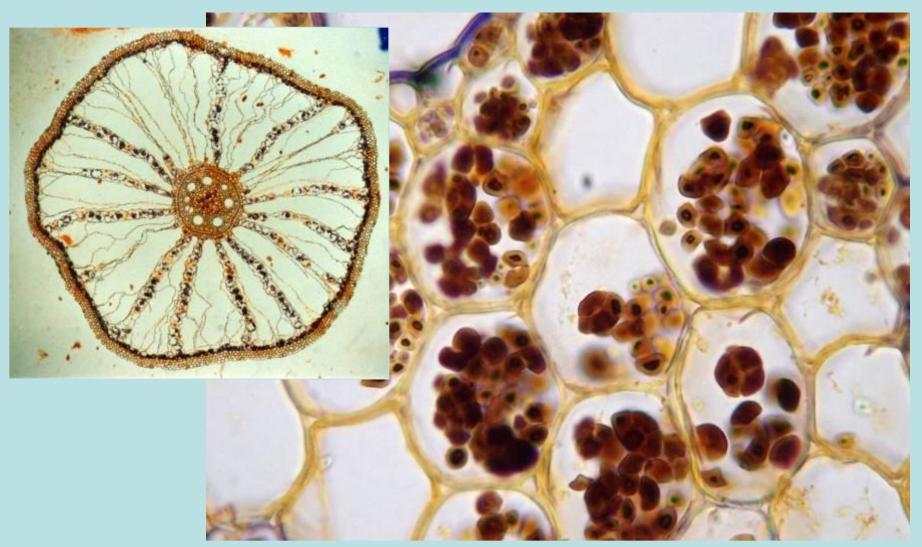
Metabolic pathways:

With oxygen


Without oxygen



Reserve carbohydrates - essential for survival under anoxic or anaerobic conditions



The weakest point: damaged apical meristems





Management supporting the growth of reed stands in fishpond littoral zones:

- Partial drawdown at any time(= smaller risk of oxygen deficiency)
- Complete drawdown in the growing season (= substrate oxidation)
- Lower fish stock density (= smaller mechanical damage)
- Mechanical protection (fence) (= smaller mechanical damage)
- Winter cutting (= less substrate for decomposition, better light penetration in spring)
- Reduced runoff from surrounding agricultural land (= reduced eutrophication)

II. Mires

Specific features: Impermeable subsoil, hence water-logging, incomplete decomposition of organic materials and peat formation.

Main types of Central European mires:





Transition mire – combined water supply



Photos: A. Kučerová



Program of mire restoration within the "Šumava Mires" Ramsar site, Czech Rep.

- CONCEPT OF TARGET WATER LEVEL:
- ➢ lifting and stabilization of water table at the + original level
- > retardation of surface discharge
- > water retention during dry periods









Gentle performance without heavy machinery

III. Wet grassland: marginal wetland ecosystem in inundation areas of fishponds and in river floodplains

Ecological studies since 1976 (MaB projects)



"Wet Meadows" near Třeboň, LTER site: Aboveground biomass and production



Inter-annual variation of seasonal maximum aboveground biomass

in the "Wet Meadows" sedge-grass marsh

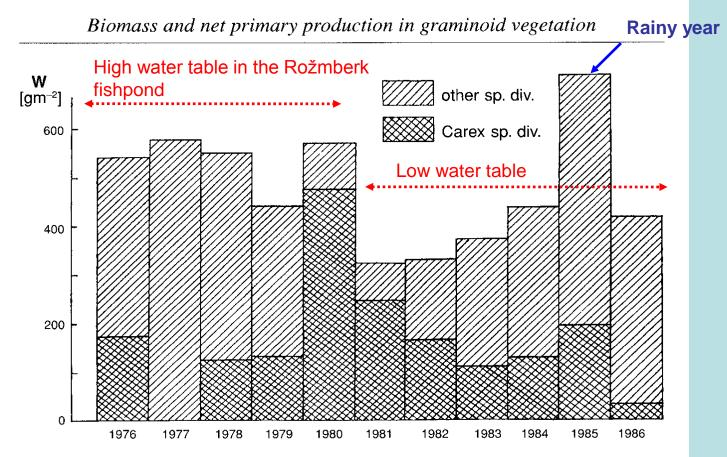


Figure 21.2 Seasonal maximum aboveground biomass, W (g m⁻² of dry mass) in an unmown stand of a sedge–grass community of the association *Caricetum gracilis* in the Wet Meadows in 11 successive years. The biomass of *Carex* spp. is shown separately, other species are predominantly *Calamagrostis canescens*

Wetlands Hydrology: human interference with it should be cautious, because

wetlands play an important role in local, regional and global water budgets and hydrological cycles, especially:

- Evapotranspiration of wetlands is nature's powerful air-conditioning tool.
- Water retention in wetlands slows down water discharge from catchments and damps water-level fluctuations in both standing and running waters.

A relatively undisturbed floodplain peforms these roles very well!



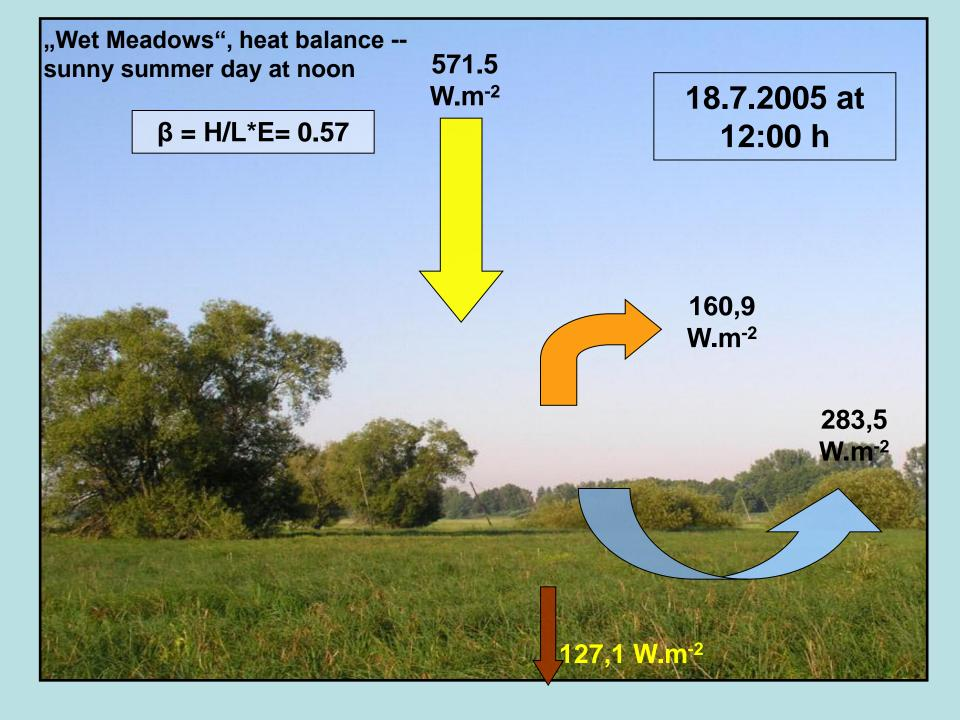
Photo D. Pithart: Lužnice River floodplain in the TBBR



Severely modified watercourses and floodplains lose these beneficial functions

Restoration of a more (near-)natural state of such a floodplain is impossible without great and costly investments

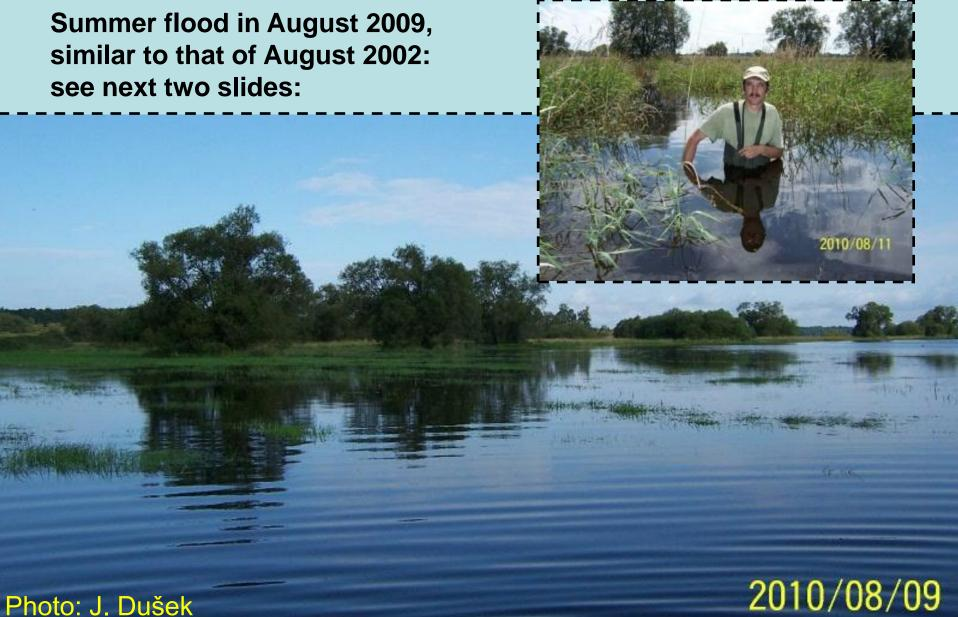


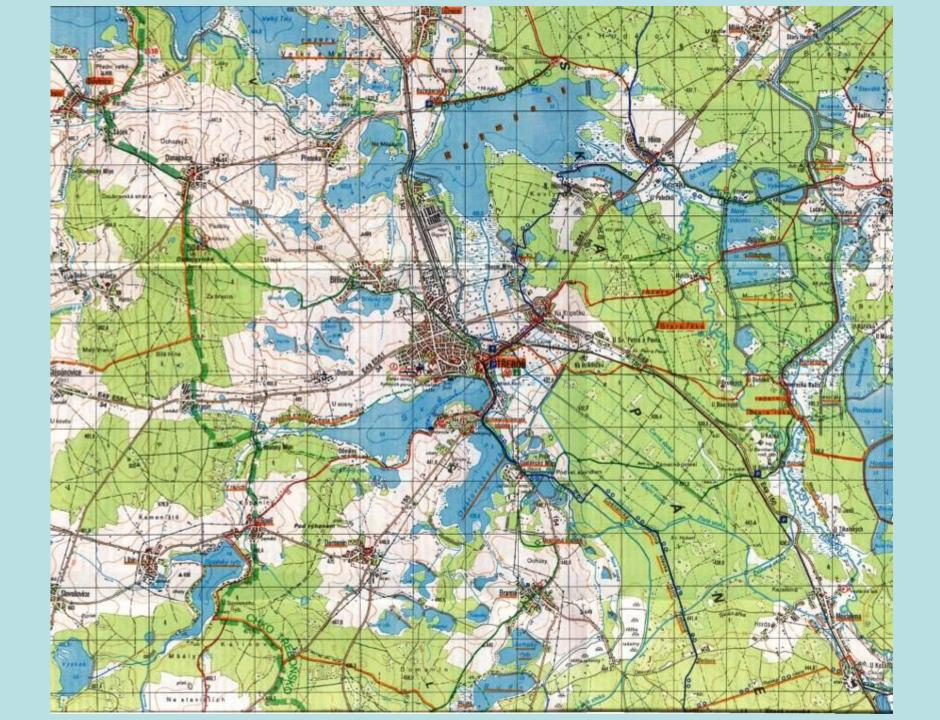


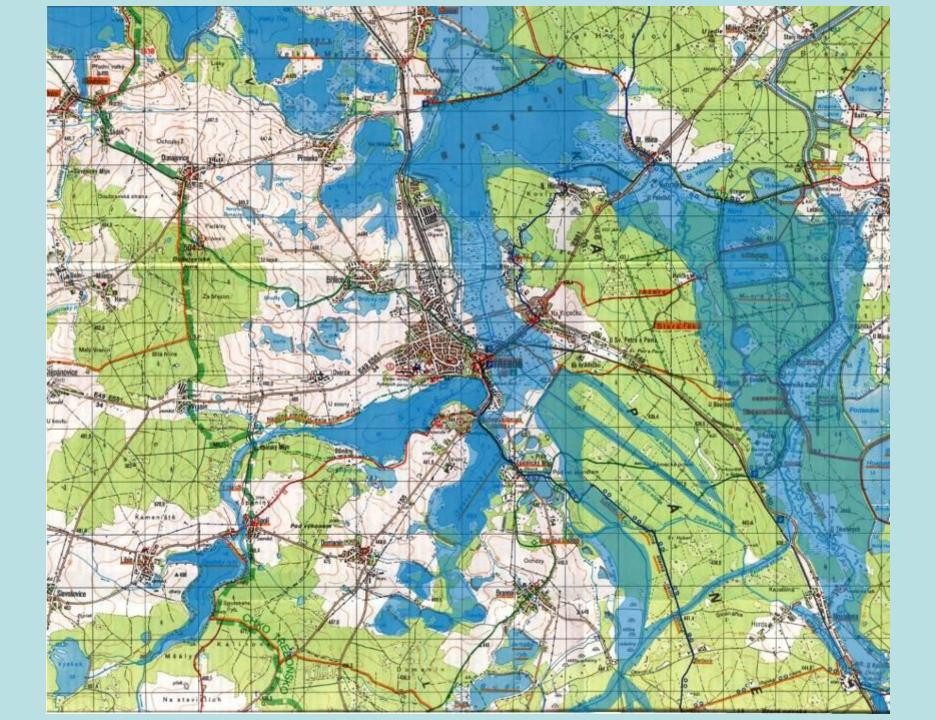
Important role of wetlands: NATURAL FLOOD CONTROL

- Slowing down of run-off, infiltration
- Storage capacity for water in the catchment (fishponds, alluvial forests, wet meadows, mires, etc.)
- Reduced and delayed water discharge, transformation of flood wave and protection of regions situated downstream


Water retention in floodplains of rivers and in fishponds, incl. wet grassland:







IV. Question: Wise (=sustainable) use and management of wetlands?



Answer:


Application of the Biosphere Reserves Concept, introduced by and forming part of UNESCO's Man and Biosphere (MaB) Program (started in 1970)

Akh - symbol of MaB, mosaic by J. Vydra

Biosphere Reserves

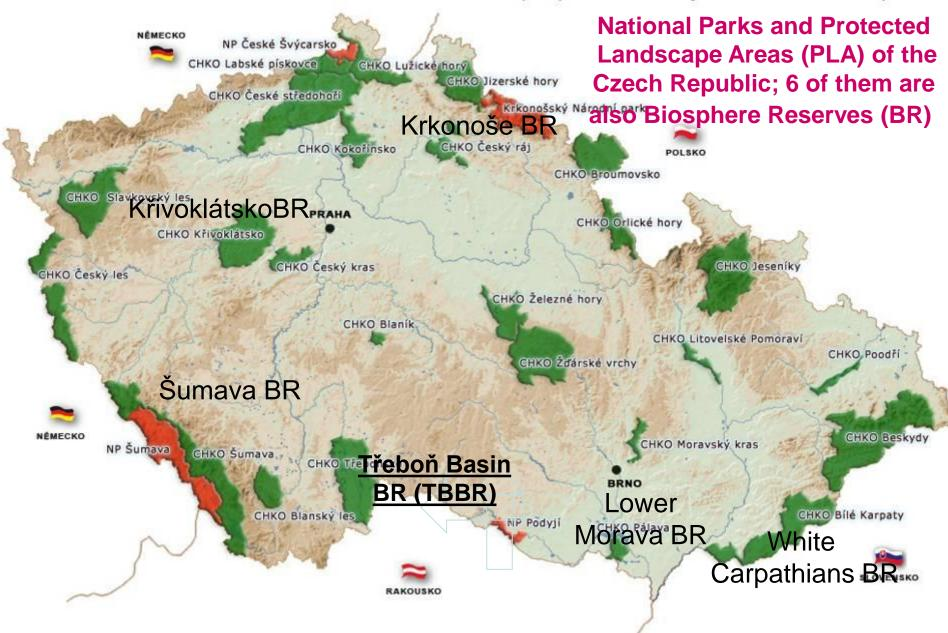
Biosphere reserves perform three main roles:

 Conservation in situ of natural and semi-natural ecosystems and landscapes



- Demonstration areas for ecologically and socio-culturally sustainable use; and
- Logistic support for research, monitoring, education, training and information exchange

Národní parky a chráněné krajinné oblasti v České republice



Ecosystem services of three main TBBR wetland types: fishponds, mires and floodplains

- "Ecosystem Services" is an anthropocentric concept which can be understood and correctly explained only within the context of natural processes and the possible human impact on them.
- This concept should never be misused against nature, e.g., in the name of short-term profit.
- Only healthy structure and functioning of wetland ecosystems provide a basis for their sustainable ecosystems services.

The role of wetlands with respect to the nature conservation function of the TBBR and "wise use" of its two Ramsar Sites (RS)

FUNCTION of the Biosfere	Wetland 1 FISHPONDS	Wetland 2 MIRES (bogs, fens)	Wetland 3 RIVERINE (floodplain)
Reserve (Trebon Basin)			
NATURE CONSER- VATION Biodiversity Habitats, Species	BR Core area 8 nat. reserves Ramsar site potential NATURA 2000 Coelanthus subtilis Haliaeetus albicilla, Sterna hirundo, Luscinia svecica, migratory birds, Lutra lutra	BR Core area 10 nat. reserves Ramsar site potential NATURA 2000 priority peatbog habitats, <i>Liparis loeselii</i> , Invertebrates (glacial relics, endemites)	BR Core area 11nat. reserves (p.Ramsar site) potential NATURA 2000 priority riverine habitats, molluscs, fishes, dragonflies, Lutra lutra

Negative impacts on and threats to wetlands in the TBBR and its two RS:

"Třeboň Fishponds" and "T. Mires"

Trebon Basin Biosphere	Wetland 1 FISHPONDS	Wetland 2 MIRES	Wetland 3 RIVERINE
Reserve		(bogs, fens)	(floodplain)
NEGATIVE IMPACTS, THREATS	with Carp stock (eutrophication	extraction of peat for agricultural purposes	Large-scale extraction of sand and gravel (habitat destruction, ground water table alter.) Decline of farming

Use of the BR concept - TBBR example, conclusions:

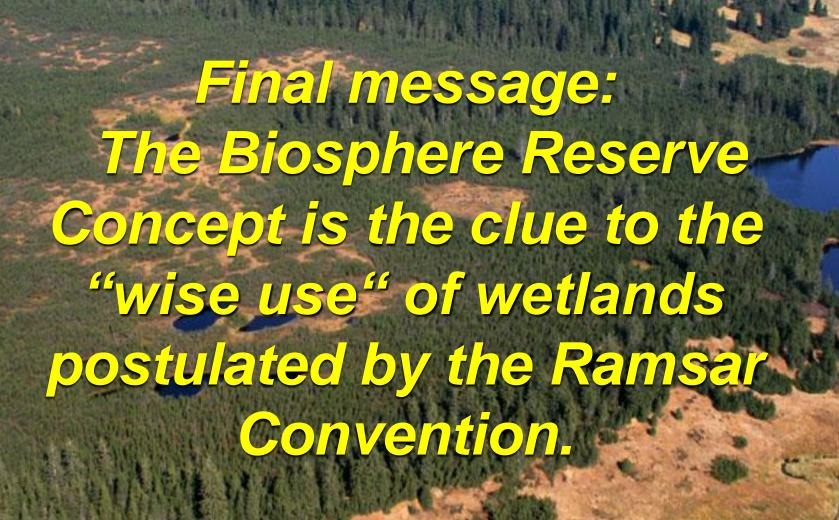
- The Třeboň Basin Biosphere Reserve (TBBR) implements successfully its three main functions with respect to wetlands and other ecosystems:
- Conservation of valuable both (semi)natural and human-made wetlands, esp. those declared as wetlands of international importance by the Ramsar Convention

Photo: J.Ševčík

Use of the BR concept - TBBR example, conclusions, continued.:

- Logistics incl. research, environmental education, support to "wise" use of wetlands.
- Sustainable use and development: public relations, contacts with stakeholders – esp. compromises with the fisheries, coordination with requirements of the local authorities, NGO's, inhabitants and visitors.
- The BR makes effective use of the fundamental ideas and documents of the MaB program: Statutary Framework of BR's, Seville Strategy for BR's (1995), and Madrid Declaration (2008).

Photo: J.Ševčík



Acknowledgements:

- Administration of the Třeboň Basin PLA/BR: especially Miroslav Hátle, Jan Ševčík, Josef Hlásek and Jiří Bureš
- Jakub Brom, Ivana Bufková,
- Andrea Kučerová, Jiří Dušek, David Pithart,
- Richard Faina, Ivo Přikryl,
- Štěpán Husák, Richard Lhotský,
- Aleš Soukup, Alena Pecháčková,
- State Nature Conservancy of the C.R.,
- Other sources.

Thanks for the use of their photographs and other information and valuable assistance

Thank you for your attention!

